



North Road Context

Legend

- Proposed Village Trail
- Land Use
- Residential
- Commercial
- Institutional
- Parks
- Agricultural
- Gabriola Commons
- Driveway entrance
- Connecting trails
- Gertie stop
- Road intersection



Gabriola's Village Trail

Why a roadside trail?

- To provide a safer environment for pedestrians and cyclists.
- To promote community health by encouraging walking and cycling.
- To reduce green house gas emissions by supporting human-powered transportation.

Why along North Road?

- To connect the businesses and community amenities of Gabriola's village core.
- To provide a safer non-vehicular option along Gabriola's busiest thoroughfare.
- To promote a pedestrian friendly, attractive village core environment that is both a community amenity and visitor attraction.

Why the north side of North Road?

- Generally, there is a wider right of way available on the north side. The trail will be constructed within the Ministry of Transportation and Infrastructure right of way.
- It is the sunny side of the road.
- There are more commercial and institutional properties on the north side.
- There is direct access to the elementary school and seniors' housing.
- There are fewer hydro poles than the south side.
- Keeping the trail on one side of the road increases efficiency of travel, and avoids the additional safety risk of crossing North Road.

What are the proposed design goals & decision criteria?

Safety First:

The trail route will be designed with safety as paramount. Potential conflicts and hazards will be minimized. The route will be clear and easy to use.

Multi-use:

The trail surfacing and width will be designed as bidirectional, and to accommodate the needs of multiple user types and ability. Wheelchairs, walking and recreational cycling are the priority uses. The trail will not be designed for vehicles (including service or emergency vehicles). The trail will also be designed to allow room for a future on-street bike lane for commuter cyclists, if possible.

Invest Wisely:

Materials and design elements will be chosen with consideration of life-cycle costs and benefits, including capital costs, maintenance costs, and life-span of materials. Allow for a phased approach if necessary.

Connect and Create Places:

The trail is an exciting opportunity to add a pedestrian connecting element to Gabriola's Village Core, linking many businesses and community destinations. Consider both the existing Village Core and potential future improvements. Design the trail so it is also an attractive amenity in and of itself, adding appeal and interest for both the community and visitors.

Environmental Responsibility:

Design the trail with consideration of our natural resources, such as trees, groundwater quality, and water use. Choose materials with consideration of local availability, carbon footprint of production, and safety for the environment.

What are the funding sources for the trail?

Funding for the trail design and construction is through the federal Community Works Fund, which supports projects that improve public infrastructure and reduce greenhouse gases.

When will the trail be constructed?

Design will continue through the summer. Construction could begin as early as 2015.

The Village Trail

Gabriola's Village Core Multi-Use Pathway
Concept Design Phase

Area I

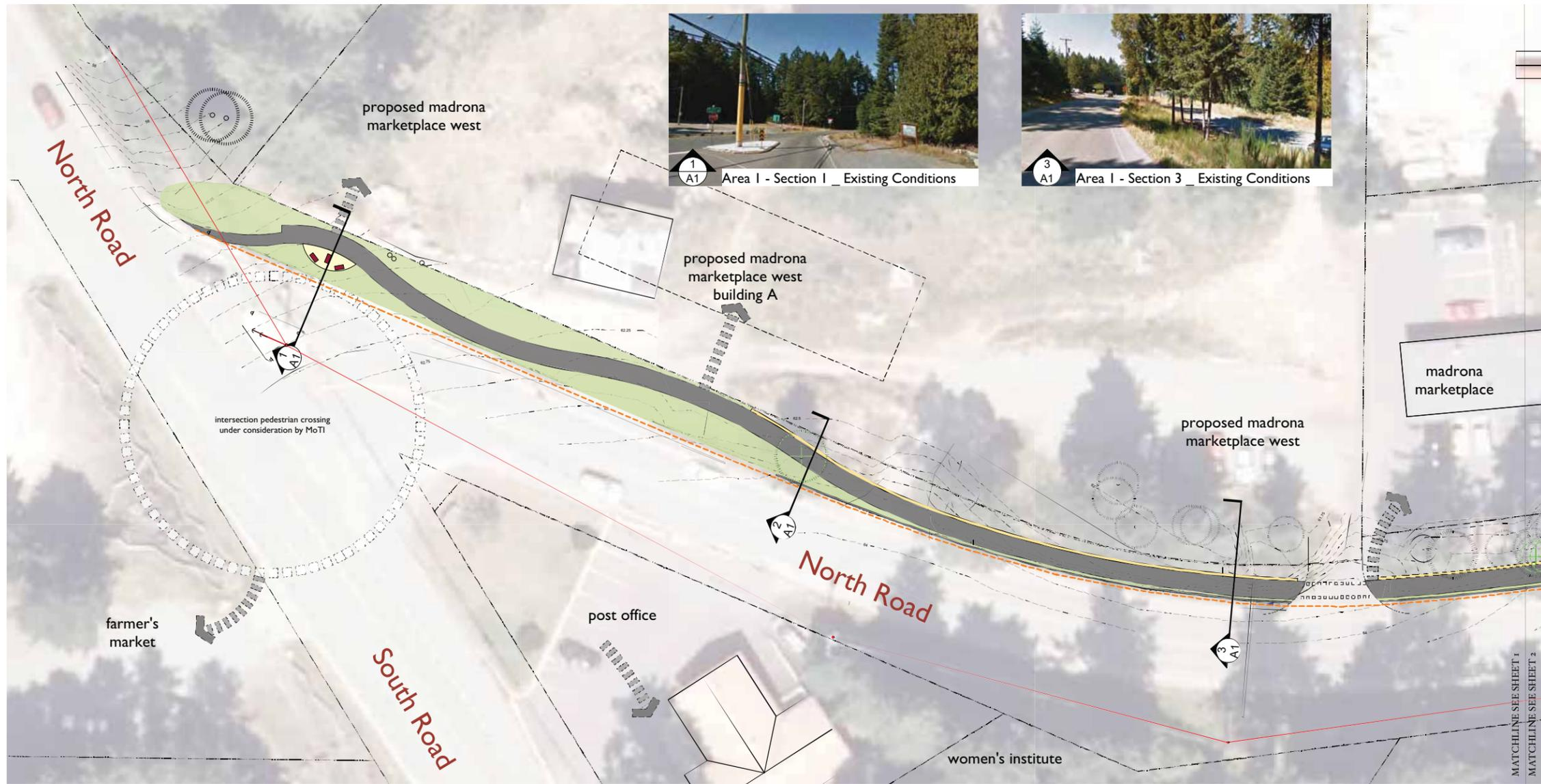
- Proposed trail alignment
- Swale, re-seeding, or re-seeded fill slope
- Retaining wall or boardwalk structure + guardrail
- Tree removal*
*some trees marked for removal may be able to be retained, pending arborist analysis. Other trees may be required to be removed due to hazard risk or pending final trail design.
- Potential future bike lane allowance (1.2m)
- Seating
- Existing trees
- Existing fencing
- Existing signage + structures
- Existing hydro poles + utilities

Key Plan



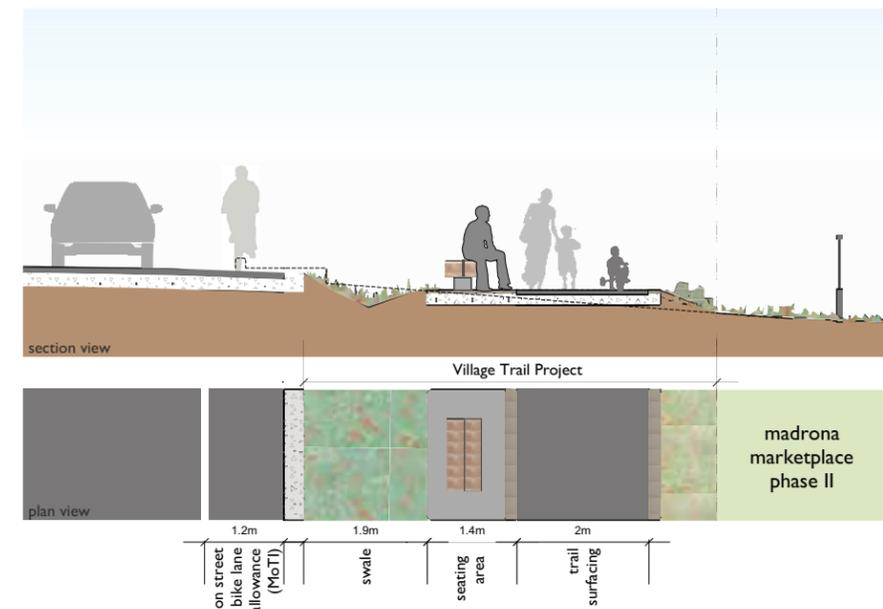
March 29, 2014

TOPOGRAPHICS
landscape architecture



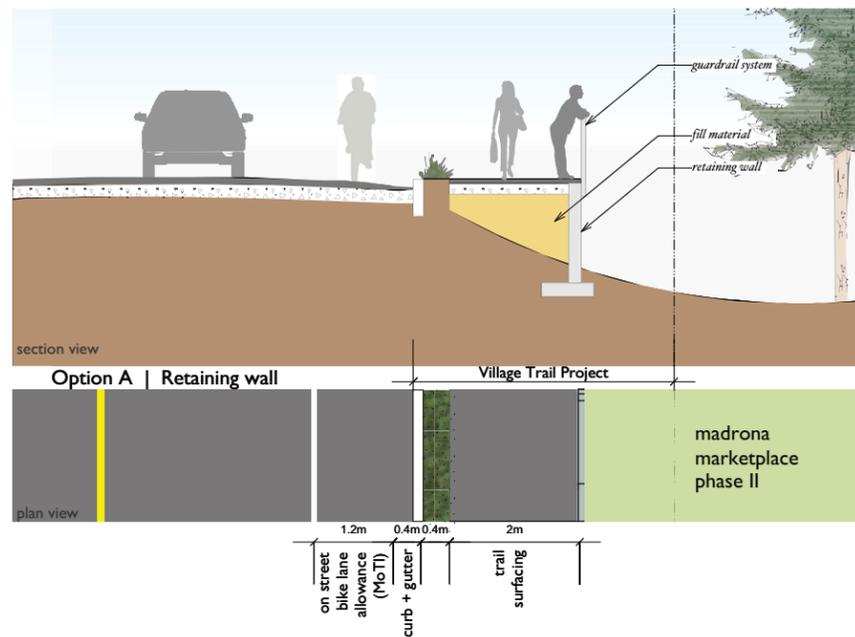
Area I - Site Plan

1:250



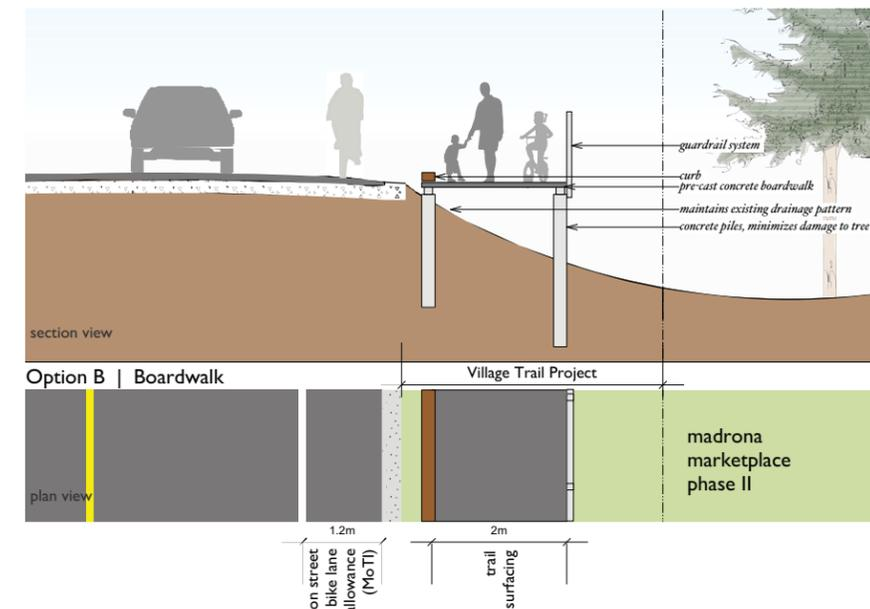
Area I - Section 1

1:50



Area I - Section 3

1:50



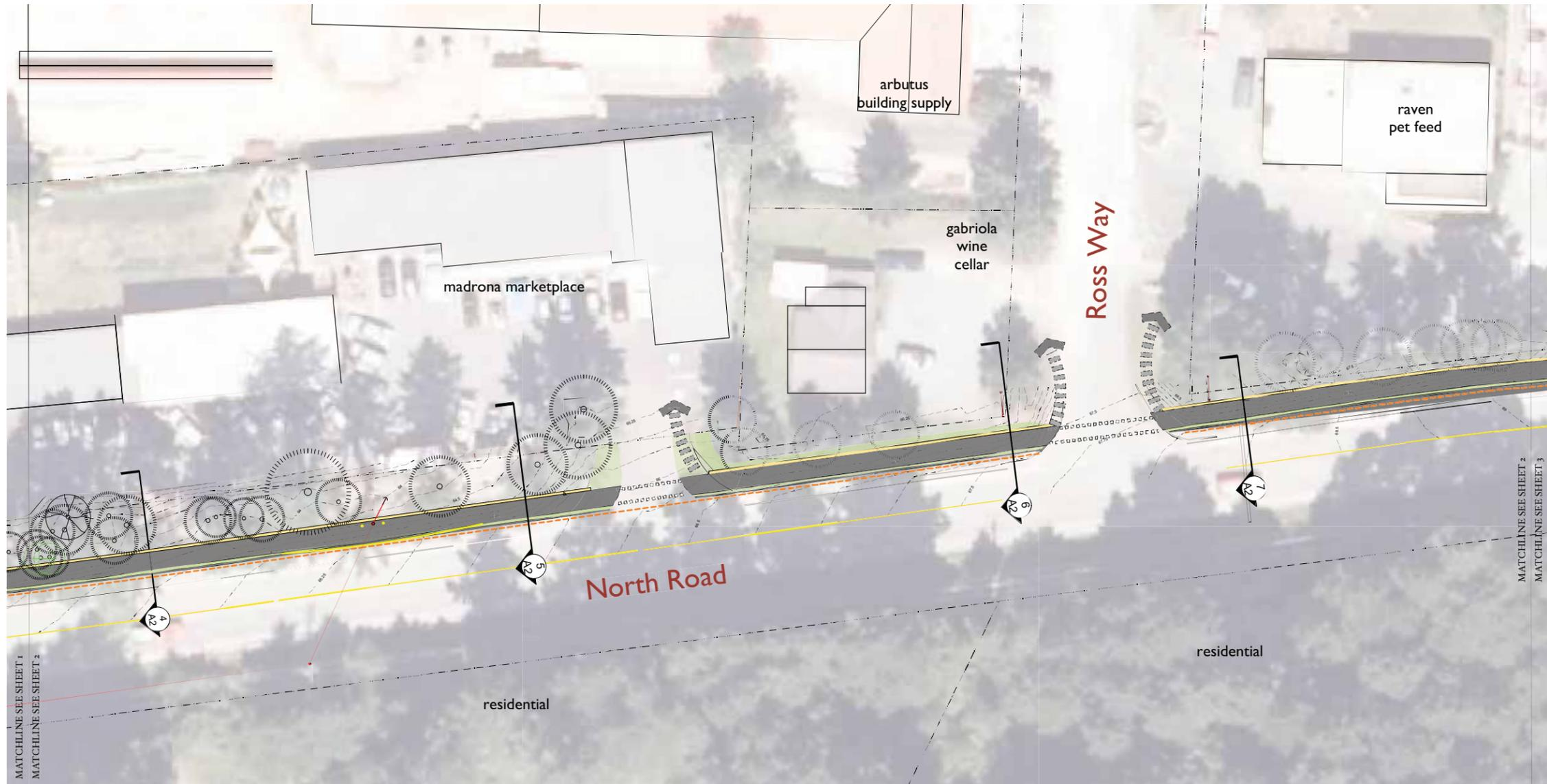
Area I - Section 3

1:50

The Village Trail

Gabriola's Village Core Multi-Use Pathway
Concept Design Phase

Area 2



- Proposed trail alignment
- Swale, re-seeding, or re-seeded fill slope
- Retaining wall or boardwalk structure + guardrail
- Tree removal*
*some trees marked for removal may be able to be retained, pending arborist analysis. Other trees may be required to be removed due to hazard risk or pending final trail design.
- Potential future bike lane allowance (1.2m)
- Seating
- Existing trees
- Existing fencing
- Existing signage + structures
- Existing hydro poles + utilities

Key Plan



March 29, 2014

TOPOGRAPHICS
landscape architecture

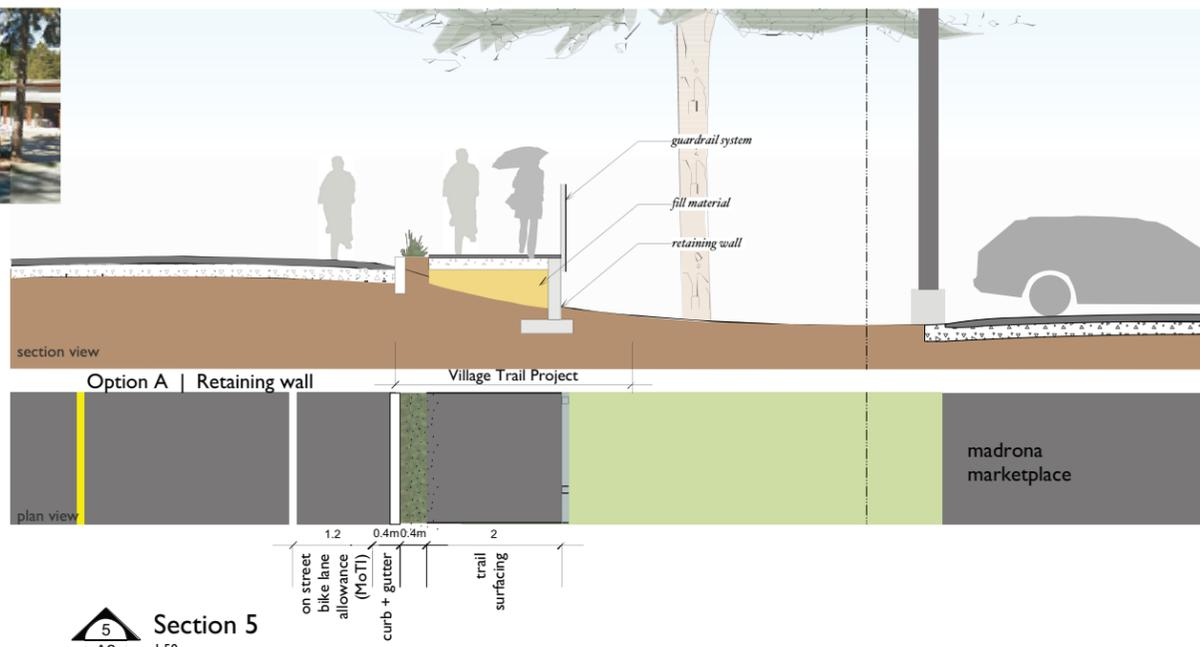


Area 1 - Site Plan

1:250



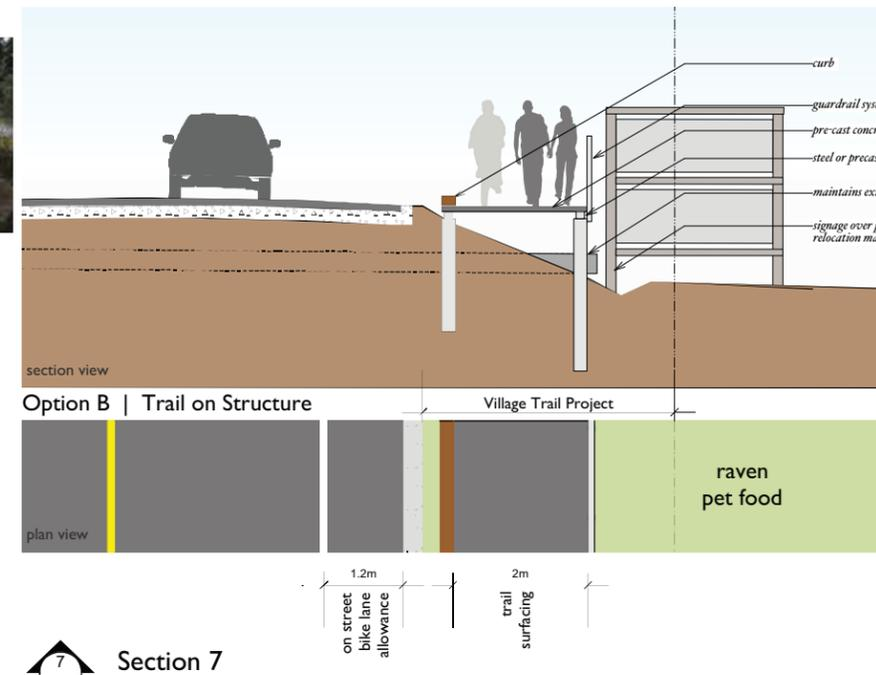
Section 5 _ Existing Conditions



Section 5
A2 1:50



Section 7 _ Existing Conditions

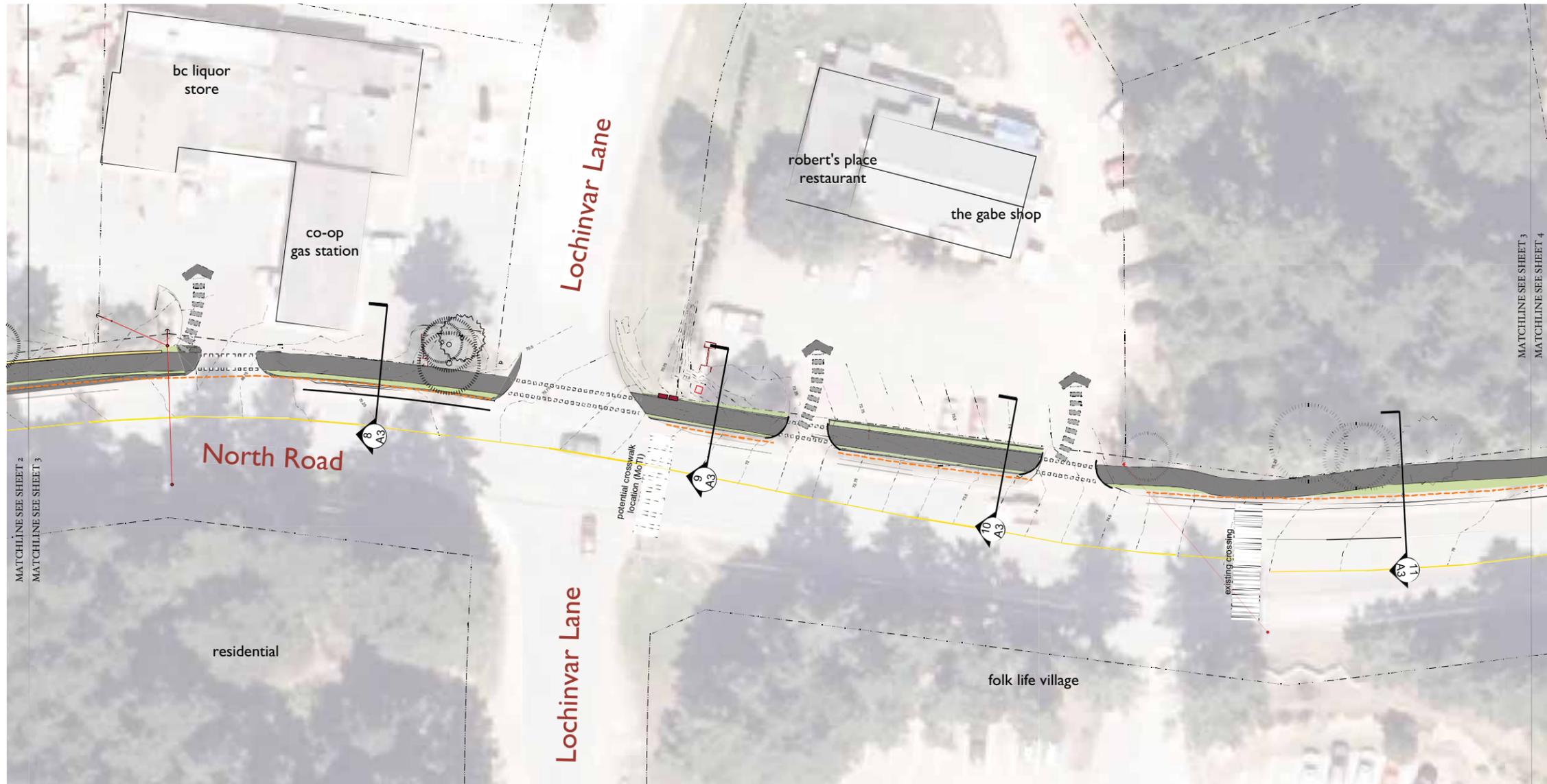


Section 7
A2 1:50

The Village Trail

Gabriola's Village Core Multi-Use Pathway
Concept Design Phase

Area 3



- Proposed trail alignment
- Swale, re-seeding, or re-seeded fill slope
- Retaining wall or boardwalk structure + guardrail
- Tree removal*
*some trees marked for removal may be able to be retained, pending arborist analysis. Other trees may be required to be removed due to hazard risk or pending final trail design.
- Potential future bike lane allowance (1.2m)
- Seating
- Existing trees
- Existing fencing
- Existing signage + structures
- Existing hydro poles + utilities

Key Plan



March 29, 2014

TOPOGRAPHICS
landscape architecture

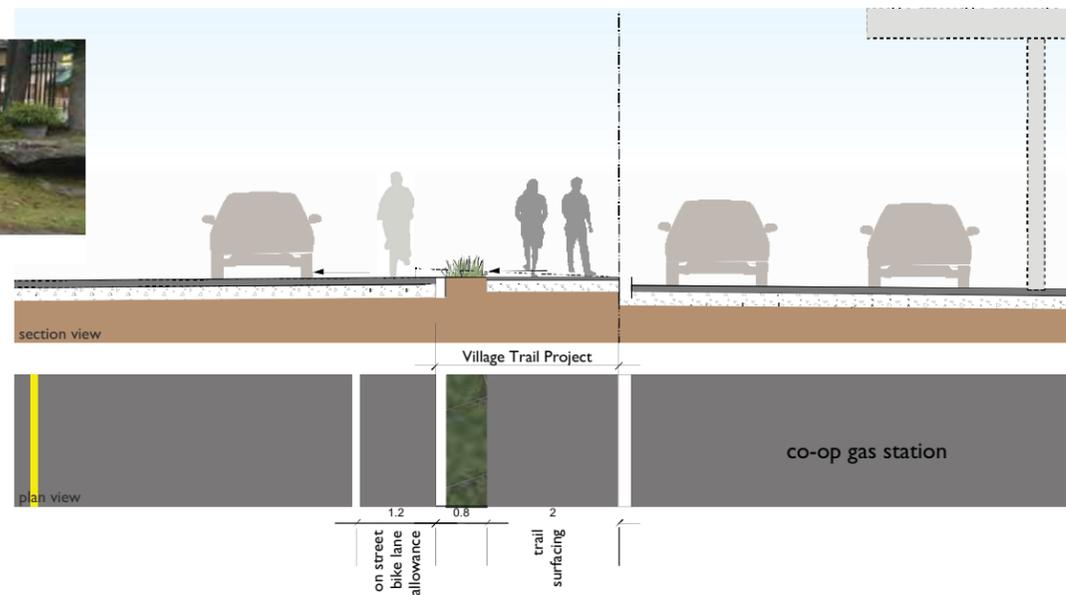


Area 3 - Site Plan

1:250



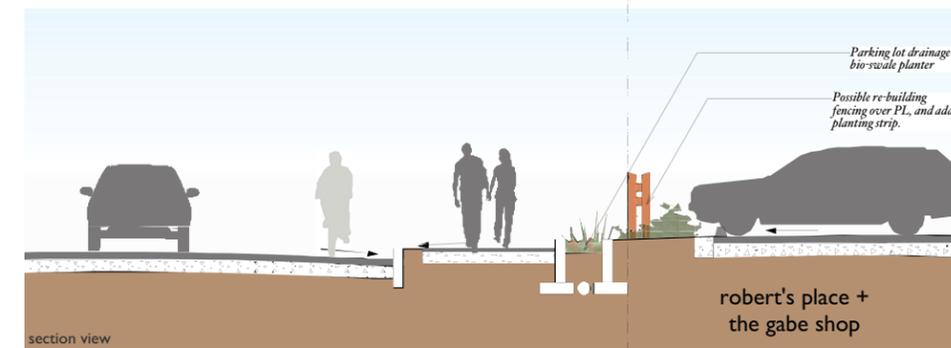
Section 8 _ Existing Conditions



Section 8
1:50



Section 10 _ Existing Conditions

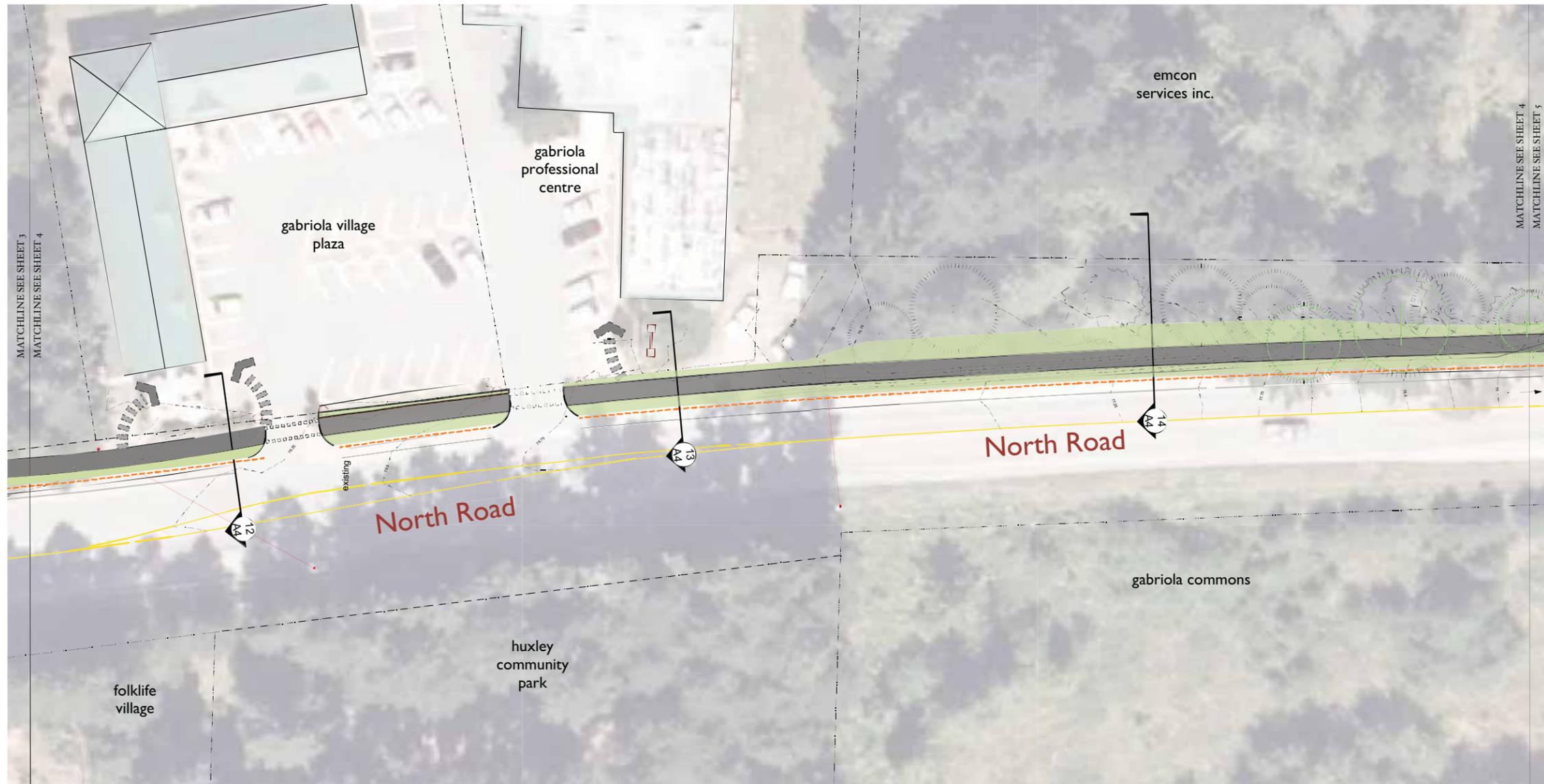


Section 10
1:50

The Village Trail

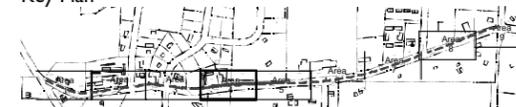
Gabriola's Village Core Multi-Use Pathway
Concept Design Phase

Area 4



- Proposed trail alignment
- Swale, re-seeding, or re-seeded fill slope
- Retaining wall or boardwalk structure + guardrail
- Tree removal*
*some trees marked for removal may be able to be retained, pending arborist analysis. Other trees may be required to be removed due to hazard risk or pending final trail design.
- Potential future bike lane allowance (1.2m)
- Seating
- Existing trees
- Existing fencing
- Existing signage + structures
- Existing hydro poles + utilities

Key Plan



March 29, 2014

TOPOGRAPHICS
landscape architecture

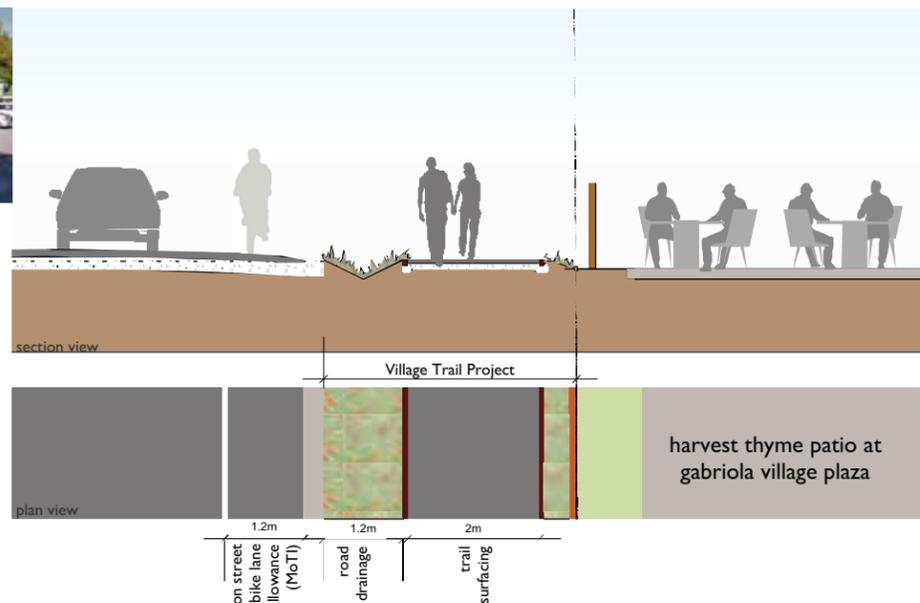


Area 4 - Site Plan

1:250



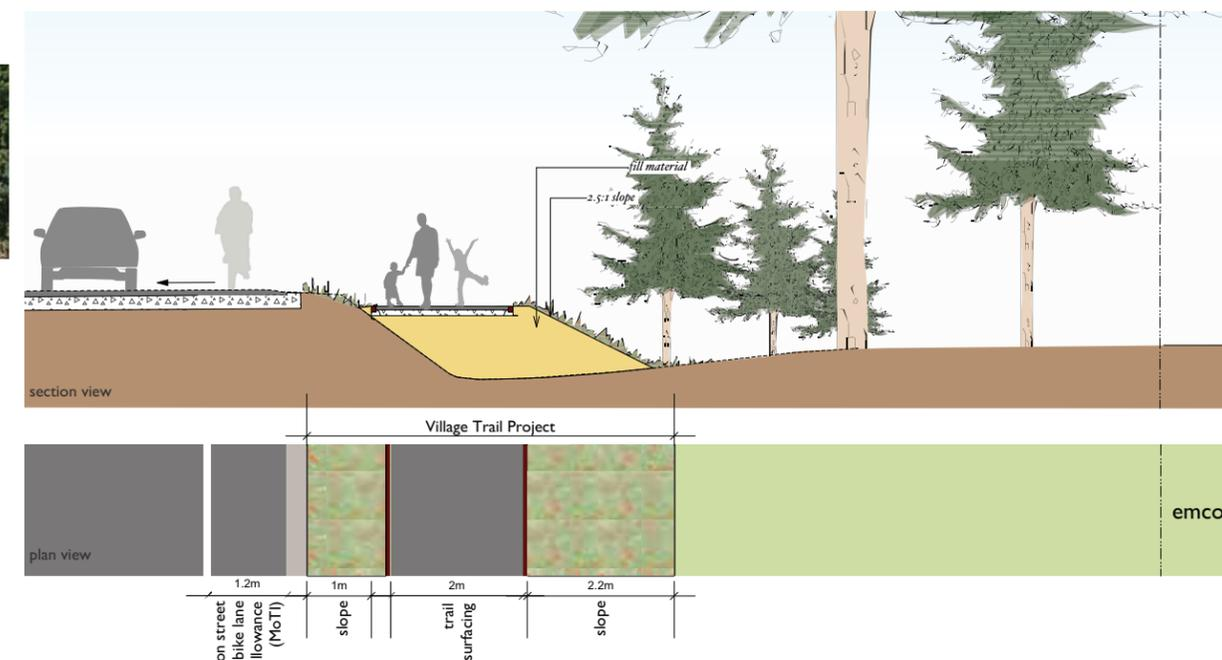
Section 12 _ Existing Conditions



Section 12
1:50



Section 14 _ Existing Conditions

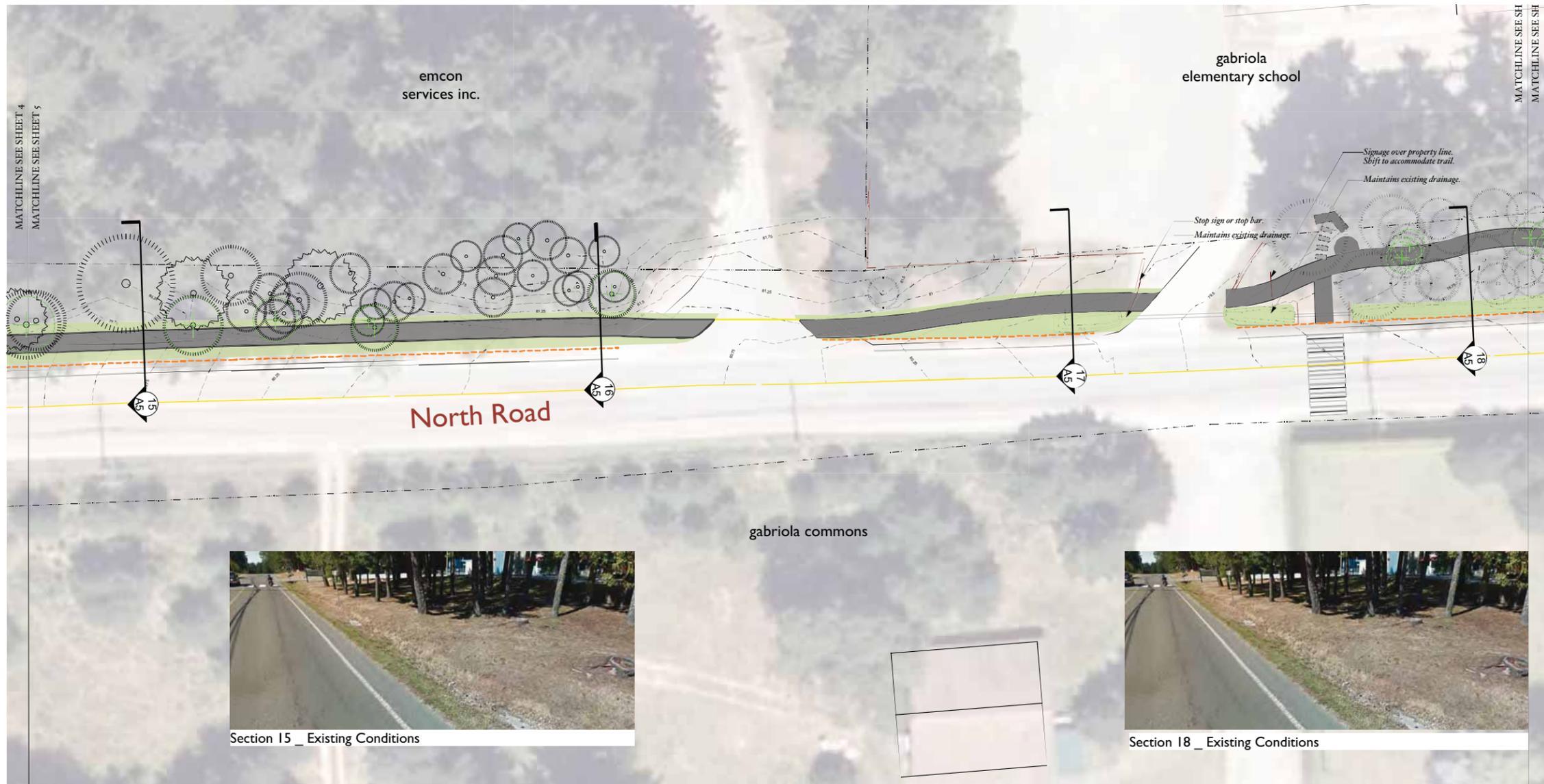


Section 14
1:50

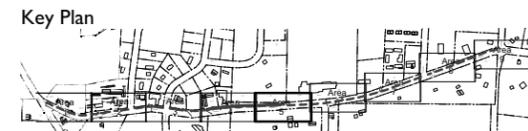
The Village Trail

Gabriola's Village Core Multi-Use Pathway
Concept Design Phase

Area 5



- Proposed trail alignment
- Swale, re-seeding, or re-seeded fill slope
- Retaining wall or boardwalk structure + guardrail
- Tree removal*
*some trees marked for removal may be able to be retained, pending arborist analysis. Other trees may be required to be removed due to hazard risk or pending final trail design.
- Potential future bike lane allowance (1.2m)
- Seating
- Existing trees
- Existing fencing
- Existing signage + structures
- Existing hydro poles + utilities



March 29, 2014

TOPOGRAPHICS
landscape architecture



Area 5 - Site Plan

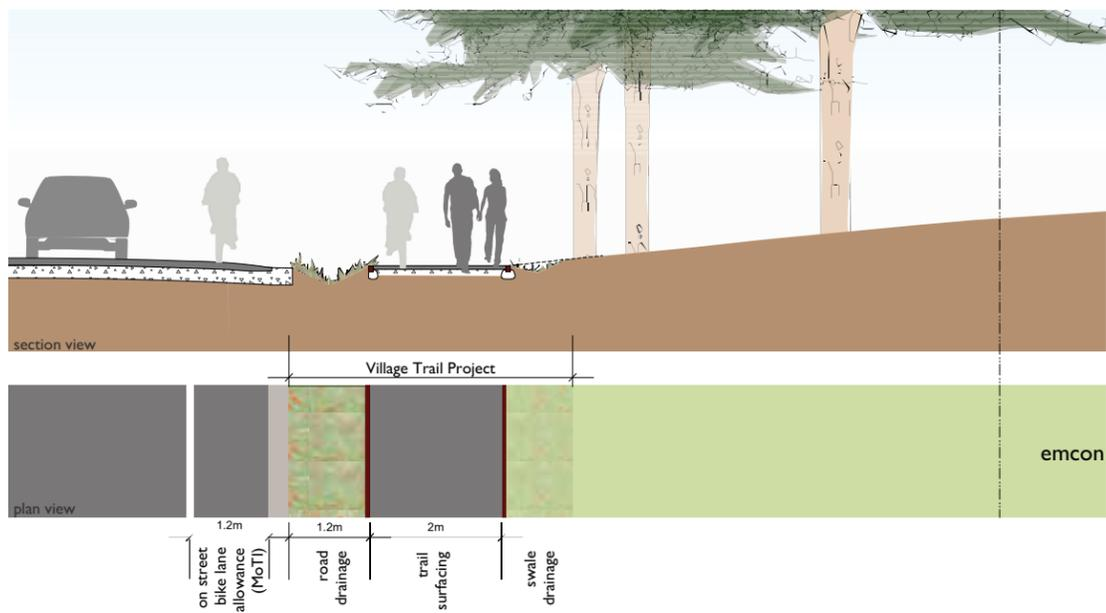
1:250



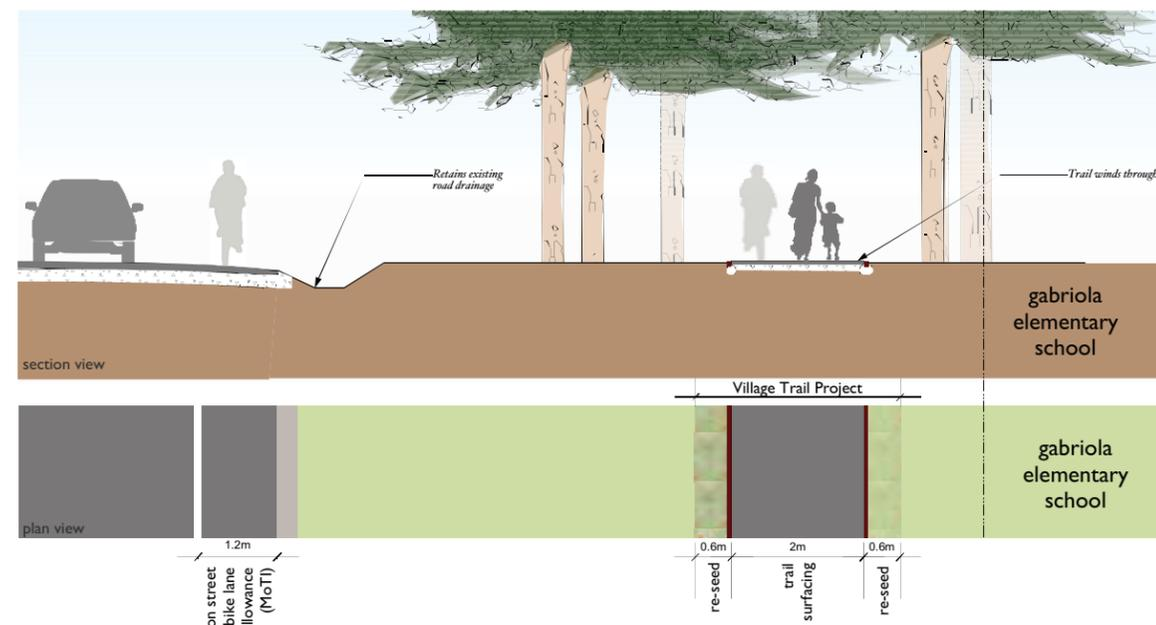
Section 15_ Existing Conditions



Section 18_ Existing Conditions



Section 15
1:50



Section 18
1:50

The Village Trail

Gabriola's Village Core Multi-Use Pathway
Concept Design Phase

Area 6



- Proposed trail alignment
- Swale, re-seeding, or re-seeded fill slope
- Retaining wall or boardwalk structure + guardrail
- Tree removal*
*some trees marked for removal may be able to be retained, pending arborist analysis. Other trees may be required to be removed due to hazard risk or pending final trail design.
- Potential future bike lane allowance (1.2m)
- Seating
- Existing trees
- Existing fencing
- Existing signage + structures
- Existing hydro poles + utilities

Key Plan



March 29, 2014

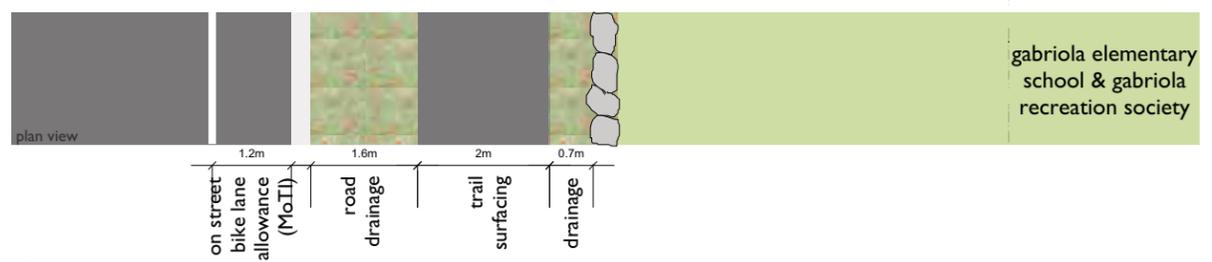
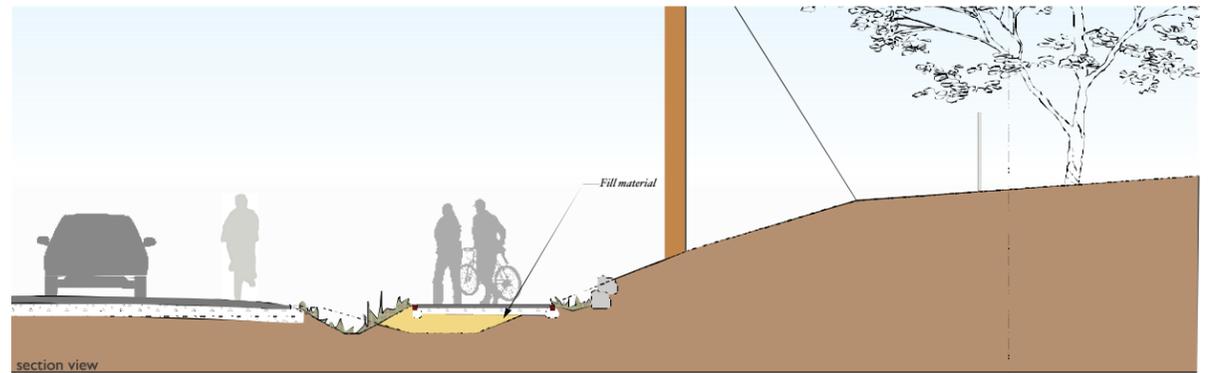
TOPOGRAPHICS
landscape architecture



Area 6 - Site Plan
1:250



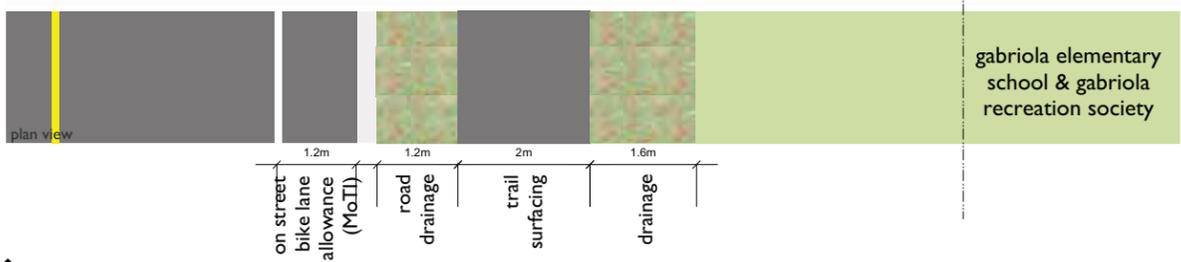
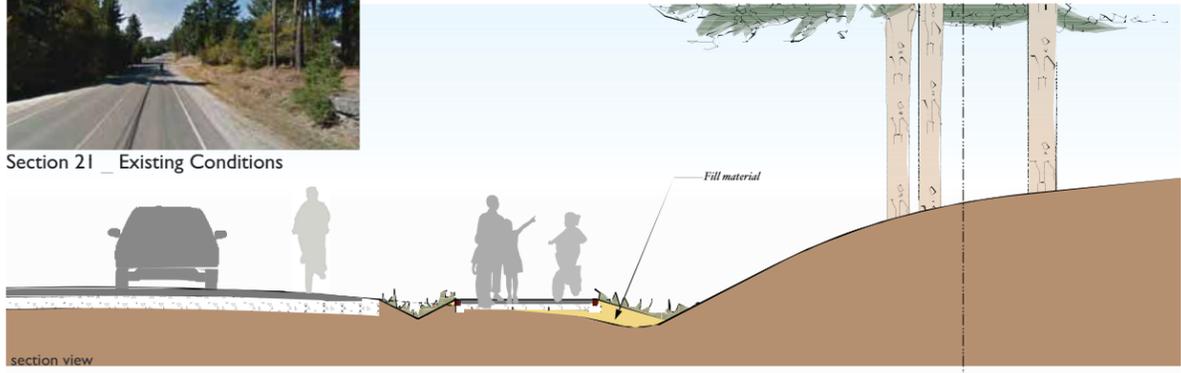
Section 19 _ Existing Conditions



19 A6 Section 19
1:50



Section 21 _ Existing Conditions



21 A6 Section 21
1:50

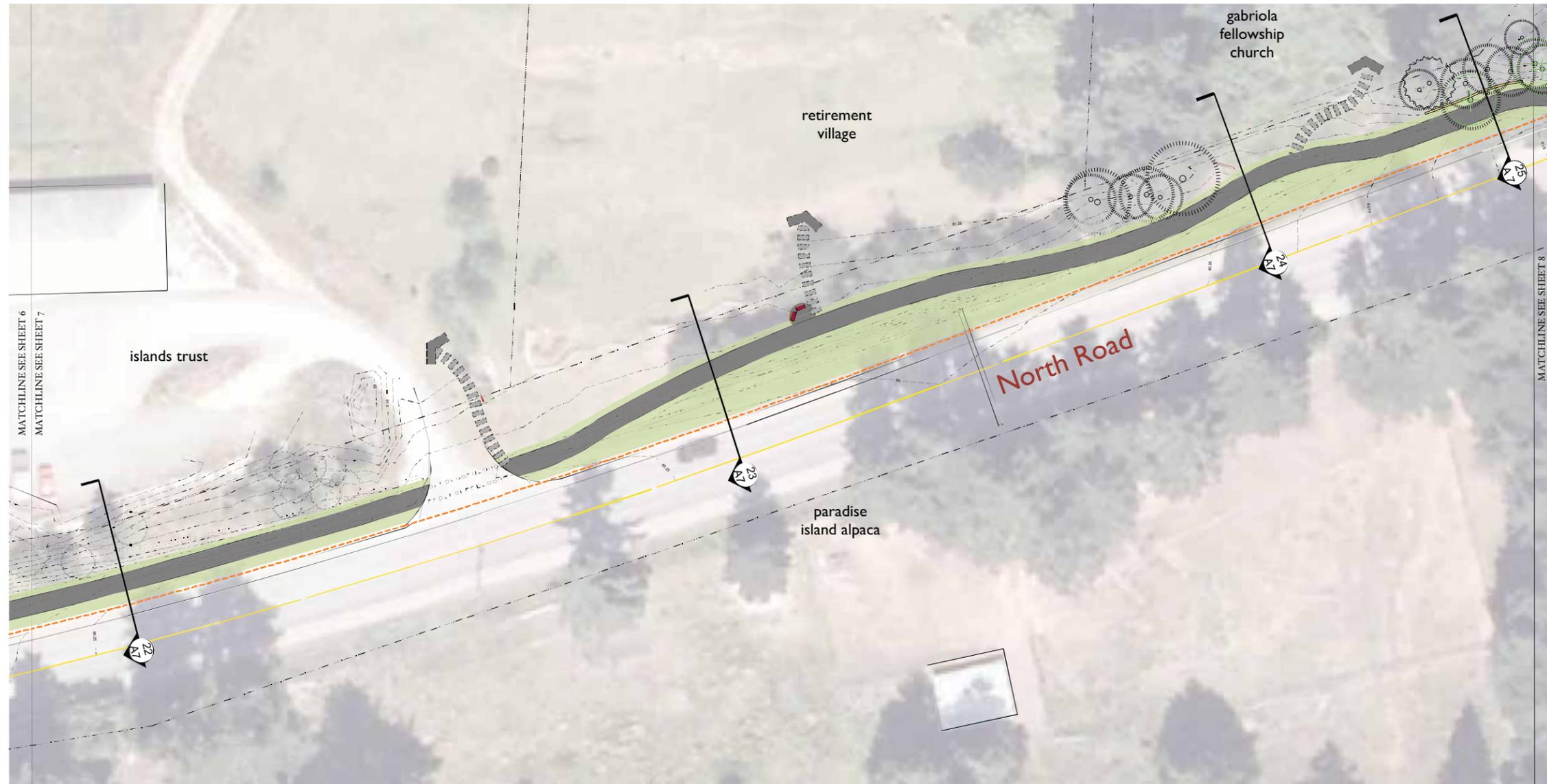
gabriola elementary school & gabriola recreation society

gabriola elementary school & gabriola recreation society

The Village Trail

Gabriola's Village Core Multi-Use Pathway
Concept Design Phase

Area 7



- Proposed trail alignment
- Swale, re-seeding, or re-seeded fill slope
- Retaining wall or boardwalk structure + guardrail
- Tree removal*
*some trees marked for removal may be able to be retained, pending arborist analysis. Other trees may be required to be removed due to hazard risk or pending final trail design.
- Potential future bike lane allowance (1.2m)
- Seating
- Existing trees
- Existing fencing
- Existing signage + structures
- Existing hydro poles + utilities

Key Plan



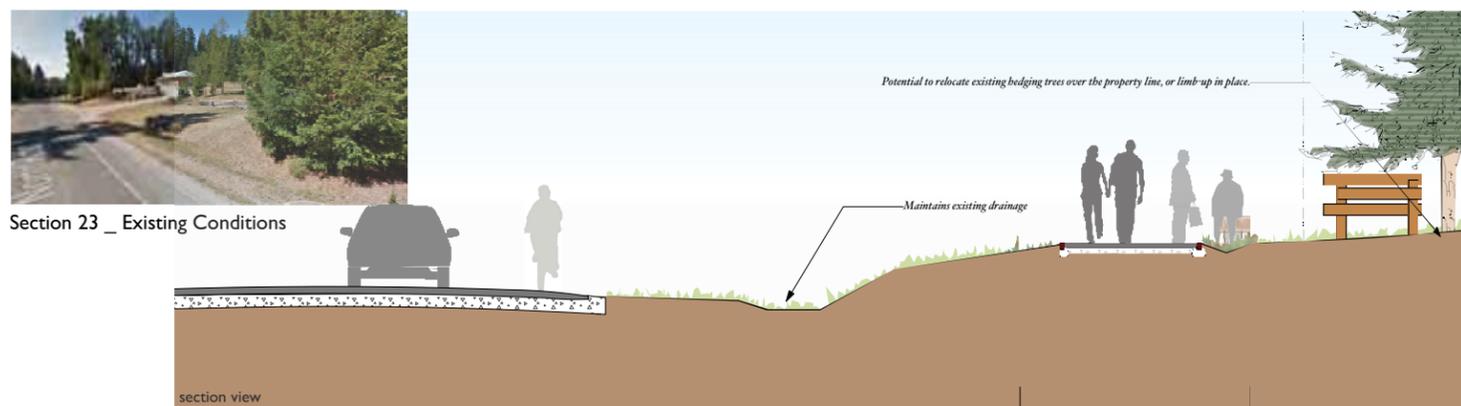
March 29, 2014

TOPOGRAPHICS
landscape architecture




Area 7 - Site Plan

1:250



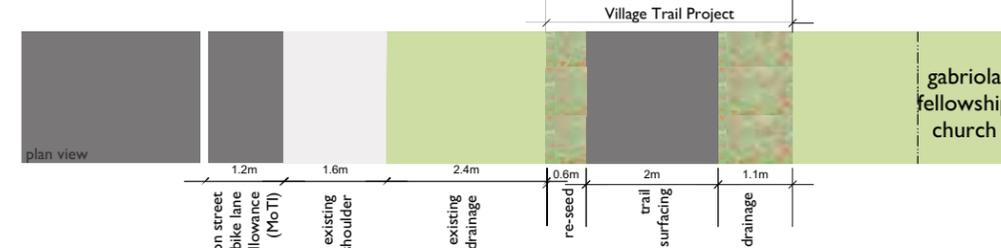
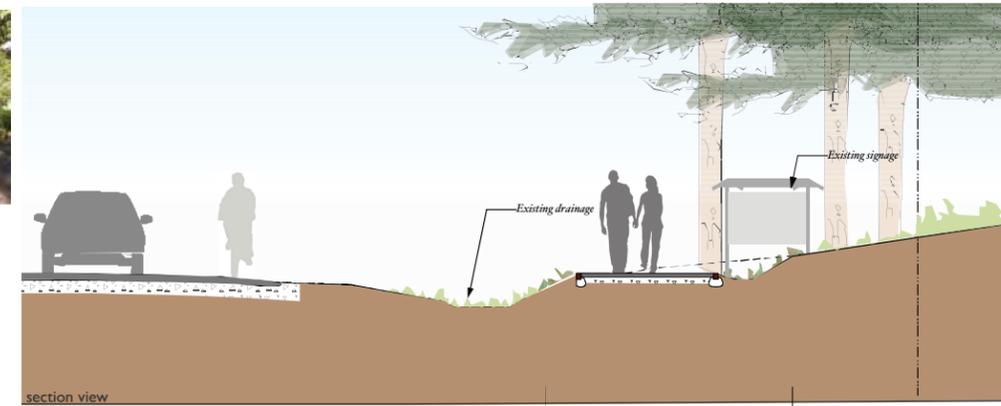
Section 23 _ Existing Conditions



Section 23
1:50



Section 24 _ Existing Conditions

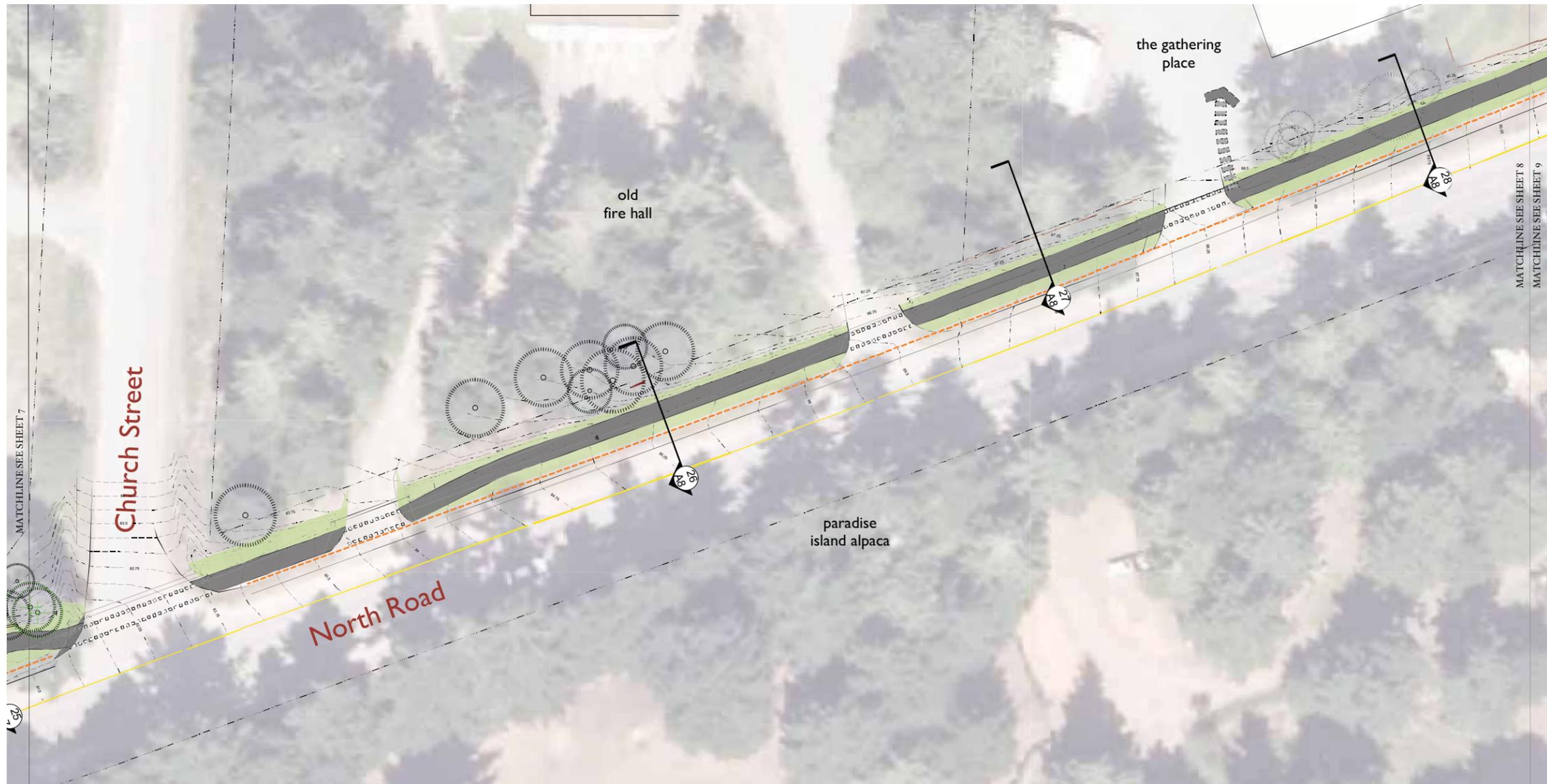


Section 24
1:50

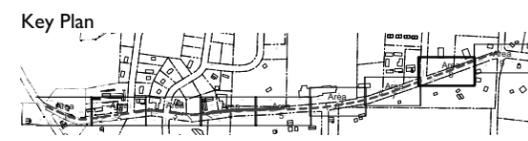
The Village Trail

Gabriola's Village Core Multi-Use Pathway
Concept Design Phase

Area 8



- Proposed trail alignment
- Swale, re-seeding, or re-seeded fill slope
- Retaining wall or boardwalk structure + guardrail
- Tree removal*
*some trees marked for removal may be able to be retained, pending arborist analysis. Other trees may be required to be removed due to hazard risk or pending final trail design.
- Potential future bike lane allowance (1.2m)
- Seating
- Existing trees
- Existing fencing
- Existing signage + structures
- Existing hydro poles + utilities



March 29, 2014

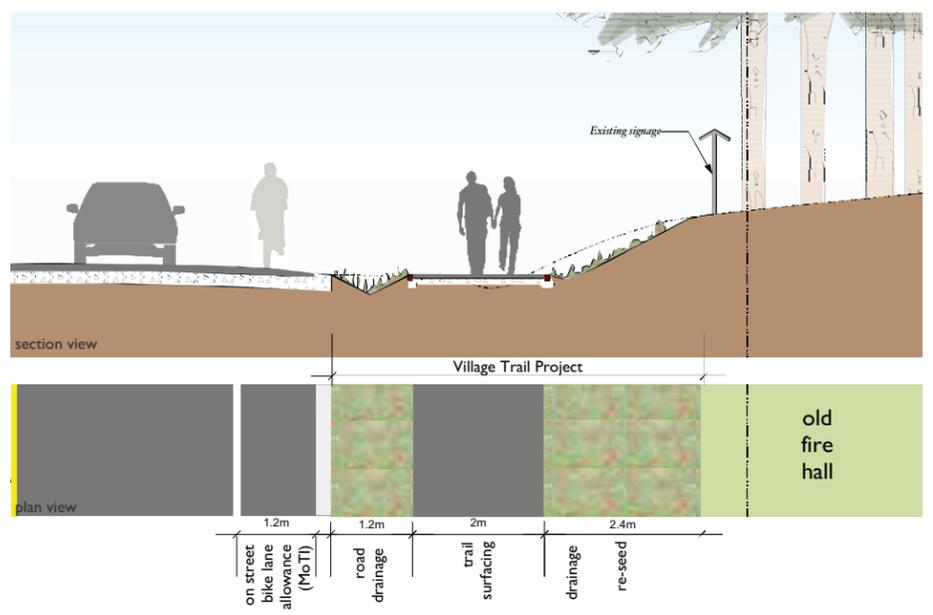
TOPOGRAPHICS
landscape architecture



Area 8 - Site Plan
1:250



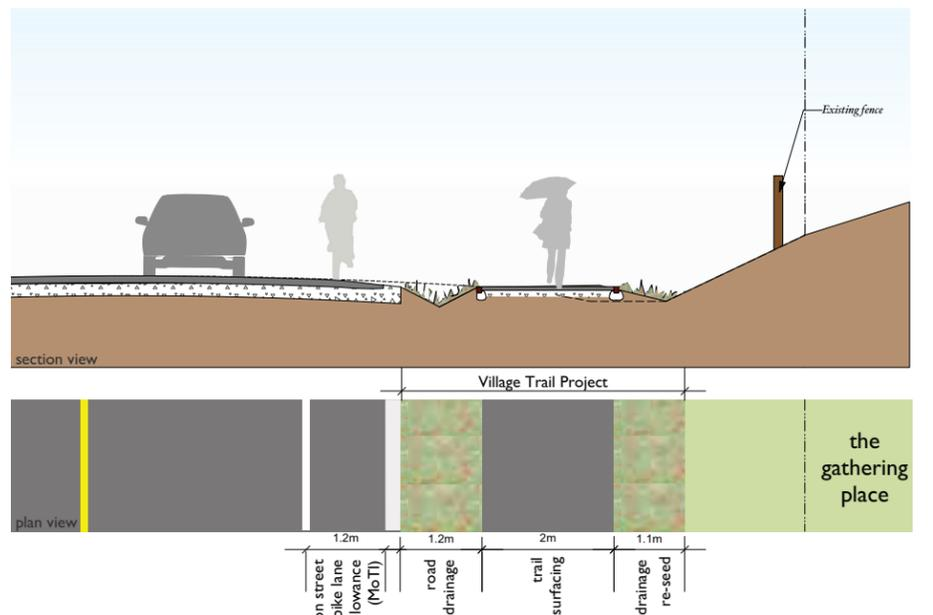
Section 26 _ Existing Conditions



Section 26
1:50



Section 27 _ Existing Conditions

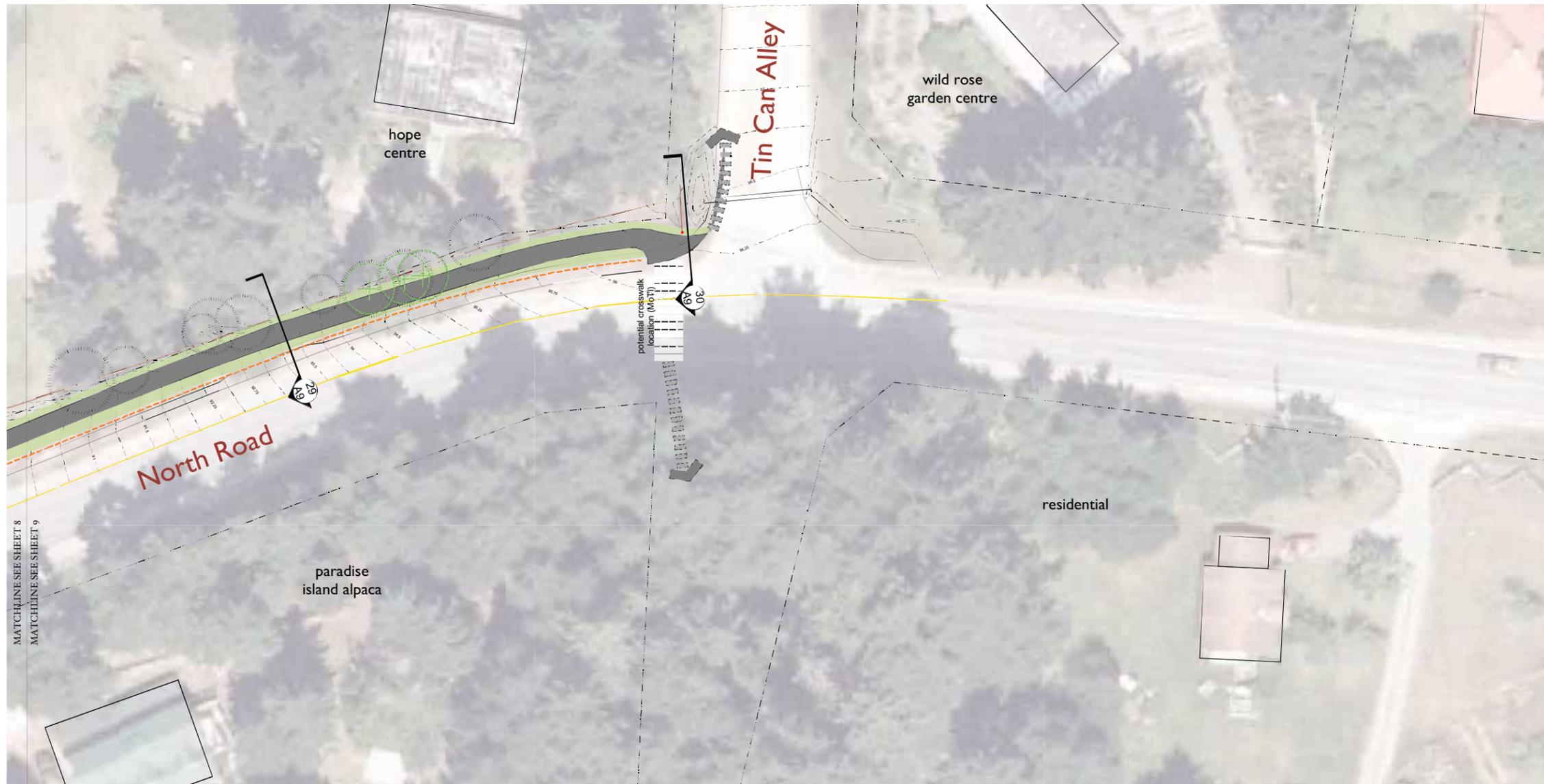


Section 27
1:50

The Village Trail

Gabriola's Village Core Multi-Use Pathway
Concept Design Phase

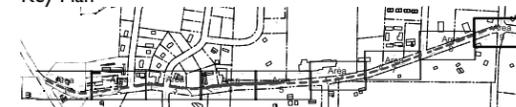
Area 9



Area 9 - Site Plan
1:250

- Proposed trail alignment
- Swale, re-seeding, or re-seeded fill slope
- Retaining wall or boardwalk structure + guardrail
- Tree removal*
*some trees marked for removal may be able to be retained, pending arborist analysis. Other trees may be required to be removed due to hazard risk or pending final trail design.
- Potential future bike lane allowance (1.2m)
- Seating
- Existing trees
- Existing fencing
- Existing signage + structures
- Existing hydro poles + utilities

Key Plan

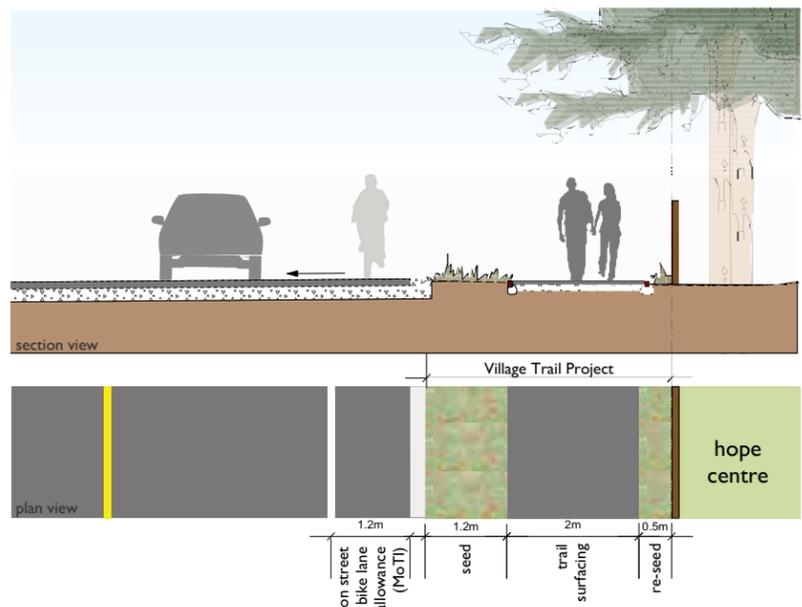


March 29, 2014

TOPOGRAPHICS
landscape architecture



Section 29 _ Existing Conditions



Section 29
1:50

Surfacing Options

Surface Material	Cost Considerations	User Experience	Environmental Considerations
<p>Compacted crushed gravel with fines.</p> 	<p>Less expensive to install than asphalt.</p> <p>Higher maintenance than asphalt. Periodic replenishment and resurfacing required to maintain compact surface, with no ruts and puddles. Weeds and plant growth can occur.</p> <p>Durability: 2-5 years depending on maintenance. Tendency to allow ruts and puddles.</p>	<ul style="list-style-type: none"> • Softer surface, preferred by runners. • Can be rougher for wheels. • Attractive material, although can be weedy. • Pleasant sound when walked on. 	<ul style="list-style-type: none"> • Can be more locally sourced. • Somewhat permeable.
<p>Asphalt</p> 	<p>More expensive to install than gravel.</p> <p>Maintenance includes patching cracks and potholes.</p> <p>Durability: estimated at 10-15 years before needing repairs.</p>	<ul style="list-style-type: none"> • Smooth finish, good for wheels. • Can be painted with a edge stripe or other pavement markings for night-time visibility. 	<ul style="list-style-type: none"> • Contains petroleum products • High embodied energy. • Not permeable, trail drainage shoulder or swale necessary.

Edging Options for Village Core



No Edging _ Standard for east of Professional Centre

Option B_ Brick-like



Option C_ Concrete Pavers

Option A_ Irregular Concrete Pavers

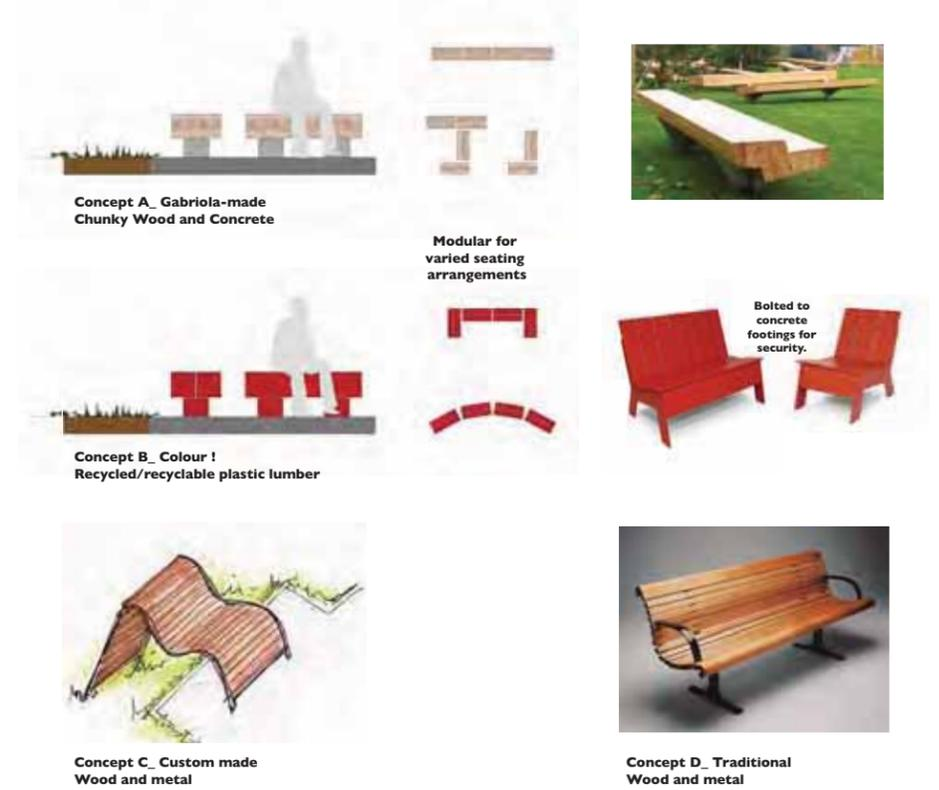
The Village Trail

Gabriola's Village Core Multi-Use Pathway

Slope Retention Options

Material	Cost Considerations	Environmental Considerations
<p>Gabriola Sandstone</p> <p>Many styles are possible.</p> 	<p>To support a guardrail and for durability, a well-crafted wall will be required. However, with inexpensive local sandstone material available, the cost is comparable or less expensive than concrete options.</p>	<p>Locally sourced - less carbon for transportation.</p> <p>May require a wider footprint for construction than concrete options - may require removal of more trees.</p>
<p>Concrete block</p> <p>Many styles are possible.</p> 	<p>Easy to install, inexpensive material. Requires shipping to Gabriola.</p>	<p>Concrete is a high embodied energy material. Shipping to Gabriola is required.</p> <p>Likely a narrower construction footprint than stone wall options - potentially less damage to trees.</p>
<p>Cast in Place Concrete Wall</p> <p>Many styles are possible.</p> 	<p>Generally more costly than the retaining wall options. Costs dependant on final design and materials.</p> <p>Wood is problematic for durability, maintenance, and slip-resistance.</p> <p>Alternative decking materials include pre-cast concrete planks, and recycled plastic lumber.</p>	<p>Concrete is a high embodied energy material. Shipping to Gabriola is required.</p> <p>Likely a narrower construction footprint than stone wall options - potentially less damage to trees.</p> <p>Minimizes damage to tree roots. Maintains existing drainage pattern.</p>

Seating Style Concepts



Guardrail Style Concepts

