Official Community Plan Review

Electoral Area 'H'

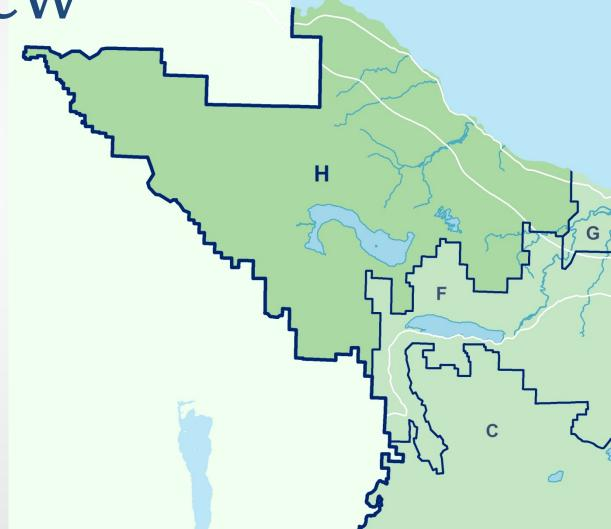
Public Information Meeting

November 22, 2017

Lighthouse Community Hall







Tonight's Agenda

- 1. Presentation by Planning Staff
- 2. Questions and Answers



Project Timeline





Next steps

1 st & 2 nd Reading	October 24	
Referrals sent to agencies and First Nations	After 1 st reading	
Public Information Meeting	TODAY	
Public Hearing	December 6	
3 rd reading and adoption	Tentatively December 12 th or first meeting in January	



Key Community Input - Phase 2

Topic	What the community said	
Natural and Cultural	Maintain a healthy environment and protect cultural history	
Assets	 Support recreation and tourism that has a low impact on the environment and takes advantage of the area's natural assets 	
Economy and	Grow the local economy and create local jobs	
Services	 Attract more services to the area, particularly health services like a doctor and pharmacy 	
Affordable and	• Create affordable and diverse housing but maintain the rural,	
Diverse Housing	single family neighbourhoods we moved here for	
Climate Change and	Provide education about climate change	
Hazards	Improve wildfire preparedness and adapt to future sea level rise	
	Reduce greenhouse gas emissions	
Transportation	Improve local and regional transportation	
The Development Strategy	 Encourage growth in village centres and keep rural lands rural but consider some development outside Village Centres in key locations and that meet specific conditions 	



Evolution of the OCP Drafts

November – December 2016	Draft Version 1 for Working Group Discussion – some OCP sections
May 10, 2017	Draft Version 2, Sections 1-7
June 20, 2017	Draft Version 2, Section 8 DPAs
October 6, 2017	Draft Version 3 posted to website
October 24, 2017	RDN Board gave 1 st and 2 nd reading with two changes to Draft Version 3
October 30, 2017	Proposed Bylaw No. 1335.06 posted to website

- Draft 1 included margin notes
- Draft 2 had accompanying "draft explained" document
- Draft 3 had annotated version showing all changes from Draft 2 as well as short "draft explained" document



Section

- *Sensitive Ecosystems
- *Natural Hazard Areas
- *Freshwater Resources
 - *Marine Environment
- *Climate Change & Energy



Section

*Agriculture &

Aquaculture

* Forestry

3

*Mineral, Gravel and Hydrocarbon Resources



Section

*Parks & Open Space

*Community & Institutional

Community Water & Sewer Systems I

*Transportation Network

* Public Transportation

*Marine Transportation



Section

5

* Development Guideline Criteria

Each of the land use designations (Map 5)

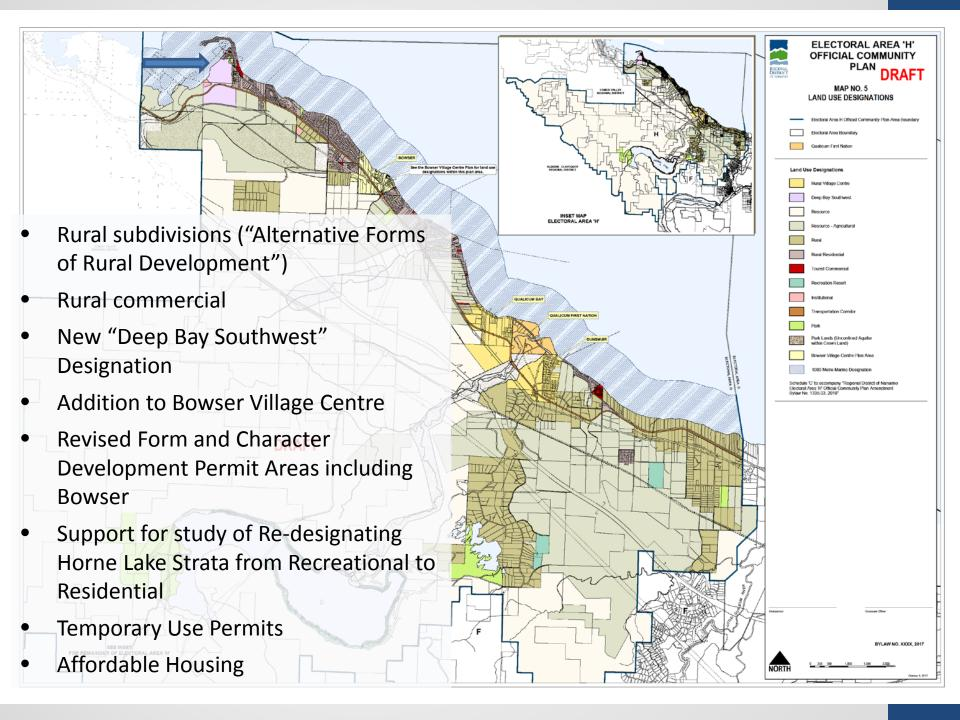
* Deep Bay

* Affordable and Accessible Housing

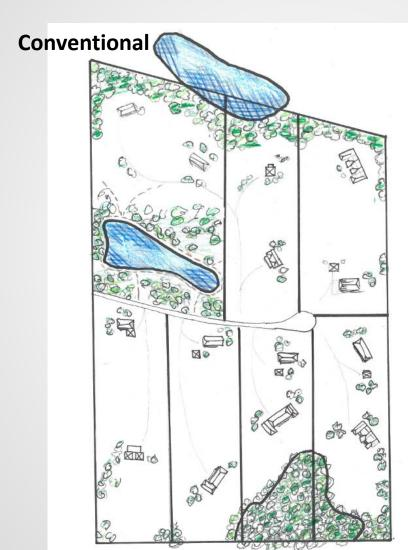
* Alternative Forms of Rural Development

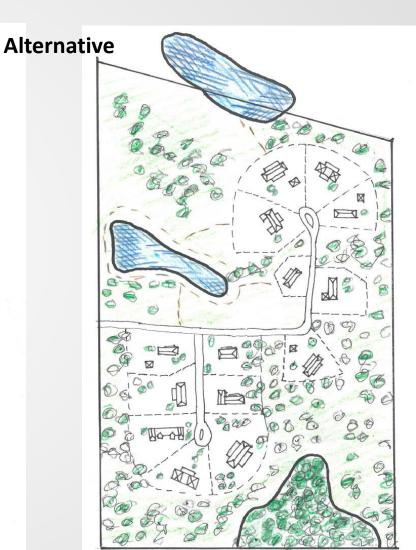
* Temporary Use Permits





Reduce Minimum Parcel Size







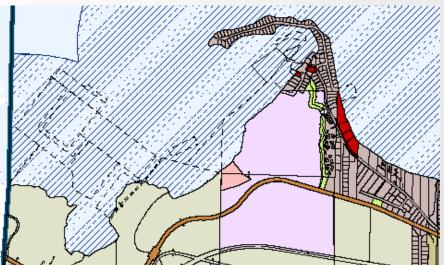
Transfer of Dwelling Potential

FROM (donor)	TO (receiver)
Rural Rural Residential	Rural Rural Residential No increased density in sensitive ecosystem or groundwater recharge area



Deep Bay Southwest

Type of Unit	Fixed maximum	Estimated within maximum of 300	Possible scenario	Total
Dwelling unit through cluster		50		50
Dwelling unit through transfer		250		250
Tourist accommodation unit	40			40
Secondary suite			75	75
Total	40	300	75	415





Bowser
Village
Centre Plan

* Village Plan adopted in 2011

* A few changes proposed



Section

* Partnerships and Economic | Opportunities

* Heritage Site Protection



Section

* Implementation Actions

* Community Amenity

Contributions



Next steps

1 st & 2 nd Reading	October 24
Referrals sent to agencies and First Nations	After 1 st reading
Public Information Meeting	TODAY
Public Hearing	December 6
3 rd reading and adoption	Tentatively December 12 th or first meeting in January



Tonight's Agenda

- 1. Presentation by Planning Staff
- 2. Questions and Answers

